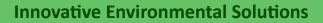
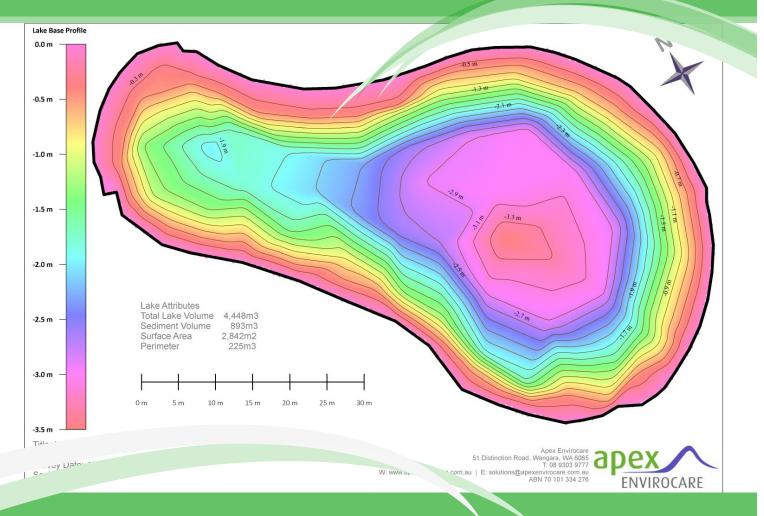
Pond Surveys The First Step to Healthy Waterways





Apex Envirocare now offers detailed pond surveys which allow stakeholders to better monitor and evaluate their waterways and make informed decisions on how best to manage them.

We survey the waterway using GPS software in conjunction with our Sludge Determinator to plot contours for water depth and sediment thickness as well as the waterway perimeter. The software then calculates the volume of water and sediment.

In addition water and sediment samples can be taken and sent to a NATA approved laboratory for analysis.

With the above information, a detailed database of the waterway can be established, allowing management to decide on the best form of maintenance. This may include sediment removal, use of aerators/fountains or algal control.



GEOTECHNICAL PROFESSIONALS

ENVIROCARE

51 Distinction Road, Wangara, WA 6065

Tel: 61 8 9303 9777 | Email: solutions@apexenvirocare.com.au | www.ap

Other Solutions


Innovative Environmental Solutions



Mudcat—Remote Control



Desludging Tubes



Surface Aerators



Microdredge



Algal Control



Polymer Testing



AquaBarriers



Fuel / Chemical Storage



Flood Protection



CONTAINMENT

Come and see us in our new warehouse at: **Apex Envirocare** 51 Distinction Road, Wangara, WA 6065 T: 61 8 9303 9777 E: solutions@apexenvirocare.com.au W: www.apexenvirocare.com.au



GEOTECHNICAL PROFESSIONALS